Dur	Ref:	113/1	

FO	RM	1

hereby apply for an Order under section

Cornwall Co	ouncil
-------------	--------

FORM OF APPLICATION FOR MODIFICATION ORDER

Wildlife and Countryside Act 1981

Definitive Map and Statement for the former District / Borough* of Penwith / Kerrier / Carrick / Restormel / North Cornwall / Caradon*

To: Cornwall Council

COUNCIL

of: New County Hall, Treyew Road, Truro TR1 3AY

I/We

of

53(2) of the Wildlife and Countryside Act 1981 modifying the definitive map and statement for the area by:

(a) Deleting the footpath / bridleway / restricted byway / byway open to all traffic*

from:Grid Ref......

to:Grid Ref.....

(b) Adding Restricted Byway

from: Laity Lane Gridref: SW52143771

to: C0324 from Coach Road Gridref: SW52513749

(c) Upgrading to a

from:

to:

(d) Varying /adding to the particulars relating to the footpath/bridleway/restricted byway/byway open to all traffic *

from:Grid Ref......Grid Ref.....

by providing that historical evidence has been discovered to establish a public right of way

and shown on the map accompanying this application.

* Please delete text as applicable

I / We attach copies of the following documentary evidence (including statement of witnesses) in support of this application:

DOCUMENTARY EVIDENCE IS ATTACHED

	Dr Faran 2000
Sign	Dated: 20 February 2020

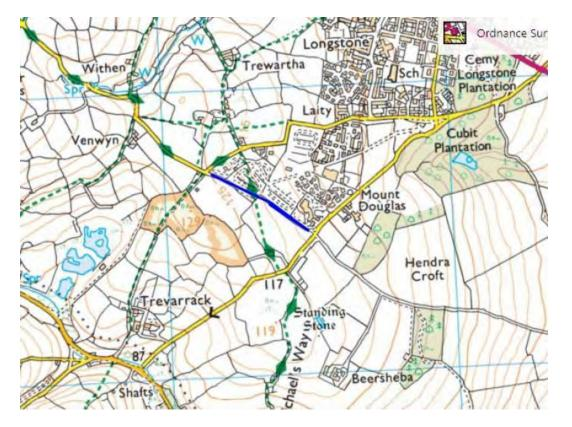
Application Details

Our Path Reference: 113/I Grid Reference: SW524375

Parish: St Ives

Map of Path:

Claimed route shown in blue.



Description of Path:

Path starts at Laity Lane SW52363759 and ends at C0324 from Coach Road SW52163770

Ancient hedged unmade track from County Road to County Road

Current Recorded Status:

Path is not recorded on the Definitive Map

Path is not recorded on the List of Streets.

Status being applied for: Restricted Byway

Notes:

Path is not believed to be obstructed. Path is believed to be walked, ridden, cycled.

Documentary Evidence

Evidence from Maps:

Old maps provide very good evidence of the history of roads and other paths. Whilst such maps themselves do not record any user rights, any routes must have been significant enough to be mapped and the maps were intended for use by the public. If old maps clearly show the way marked as a road or old lane it is very good supportive evidence of the way being a road.

OS One Inch Ordnance Survey Maps - One-inch England and Wales, 1809 to 1913

Sheet 351 - 1896 Path is clearly shown as a road.

Ordnance Survey Maps - 25 inch England and Wales, 1841-1952

Cornwall LXVIII.4 1877 Path is clearly shown as a road or lane, plot no. 644.

OS Six Inch Ordnance Survey Maps - Six-inch England and Wales, 1888 to 1913

Cornwall LXVIII.NE 1877 Path is clearly shown as a road.

Bartholomew's Half Inch to the Mile Maps of England and Wales, 1919-1924

These half-inch to the mile (1:126,720) maps were produced with recreation use by motorists and tourists in mind, these maps were popular and influential.

Sheet 37 - Cornwall Publication date: 1903 Path is shown as Road.

<u>Martyns Map</u>

Depiction of a route on the Martyns Map 1748 shows the existence of the route at that time. Given the small scale and age of this map, it is most likely that the route was significant and used by all. It is unlikely that footpaths would be depicted.

The old road is shown on Martyns map and is positively identifiable. The depiction of this route on the Martyns map is strong evidence of the existence and significance of the route at the time.

Primary Evidence:

Inland Revenue Valuation Records - Finance (1908-10) Act 1910

These maps on their own can provide very good evidence of a RoW. If a track is uncoloured on the map and lying between hereditaments, this is very good evidence that it was excluded as being a public road. Footpaths and bridleways are usually included in the hereditament (plot area) but there is a deduction for them in the valuation.

IR 128/5/802 Shows path as white between hereditaments or passing through a gap in the coloured boundary from an excluded section signifying that the section is also excluded as being continuation of the exclusion. This is good evidence that the path was considered a Public Road. To confirm the interpretation of the exclusion, the current county road to which it connects also crosses the hereditament via a gap in the boundary and is not listed on the associated Form 37 confirming its exclusion. Part of the plot of the claimed route is listed as 'Waste by Road' confirming the route itself being claimed is road and similarly excluded.

Tithe Records

The tithe maps and apportionments are an important source of information about the history and topography of a parish. They provide details of land ownership and occupation, and the type of cultivation of the land. They were produced in order to assess the tithe payable in cash to the parish church for the support of the church and its clergy. Roads were specifically excluded from tithe payments and thus can provide valuable evidence for the existence of Rights of Way. The tithe apportionment often describes public tracks as "Common, wastes and roads" or sometimes "Roads and rivers", which are all areas which generated no tithes for the church. Often such areas excluded from tithe are shaded in a sienna coloured wash. Tithe records can provide reputable evidence on their own taken in support of other standards of public records.

Lelant - Plot 2112 Apportionment 'Road from Worvas to Trevothow'. Listed under 'Roads and Wastes' with no tithe payable.

Parish Area Books

Uny Lelant Plot no 644 is described as 'Road'

Other Evidence:

Land Ownership

Exclusion of a path from land registrations on either side is very indicative of public rights. However where an adjacent registration includes a path this does not give any indication against public rights. Land registrations sometimes deliberately or inadvertently extend ownership beyond that shown on the original deeds.

Land Registry shows the path is not registered. Land north abutting the path is registered. Land to the south is not registered.

Summary and Statement of Reasons:

All old OS mapping including Martyns Map and OS first series depicts the path as an enclosed lane, open and available for use at end of the nineteenth and beginning of the twentieth century. The OS 25 inch and associated Area Book evidence gives plot as 'Road' re-enforcing this conclusion.

The Inland Revenue map shows all the road excluded from the adjacent hereditaments. This is very good evidence that it was excluded because it was a public road. There is no evidence to suggest that the exclusion should not be interpreted in this way.

The Tithe map shows the path as a plot listed under 'Roads and Wastes' with no tithe payable.

The combination of the evidence from Old Maps, Inland Revenue map 1910 and Tithe Map gives very strong indication that the path is highway and now should be recorded with Restricted Byway Status.

In order to be able to modify the definitive map and statement, the Surveying Authority needs to have a discovery of evidence which shows, on the balance of probabilities, that highway rights exist. While no single piece of evidence is necessarily conclusive, the applicant believes that taken as a whole the evidence demonstrates highway reputation.

APPENDIX I - Documents and Photos

Entrance off Laity Lane



Entrance at eastern end (left of the gate)



OS One Inch Ordnance Survey Maps - One-inch England and Wales, 1809 to 1913

First Series 1856 path is shown as an important route

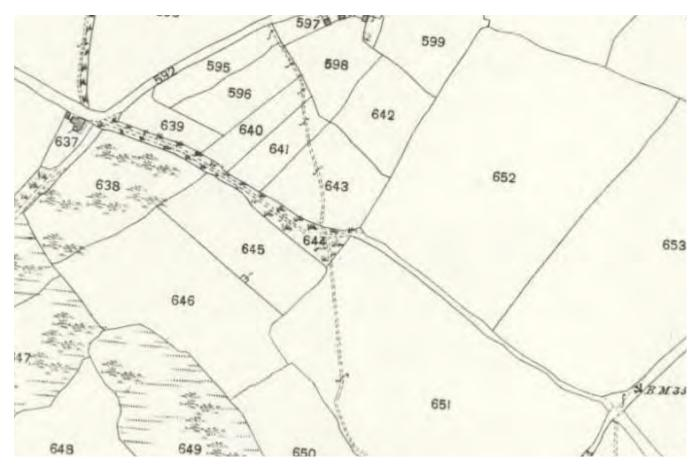


1896 version - shown in similar style to other county roads



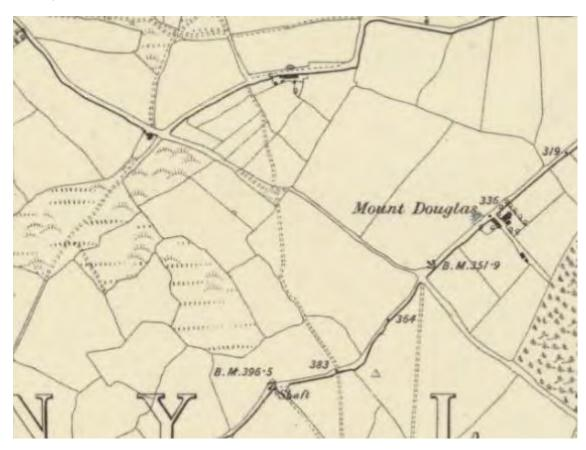
Ordnance Survey Maps - 25 inch England and Wales, 1841-1952

Plot 644



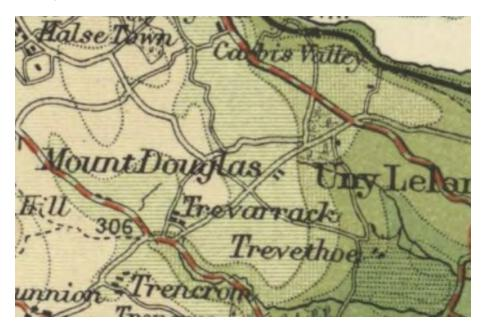
OS Six Inch Ordnance Survey Maps - Six-inch England and Wales, 1888 to 1913

Clearly shown as road



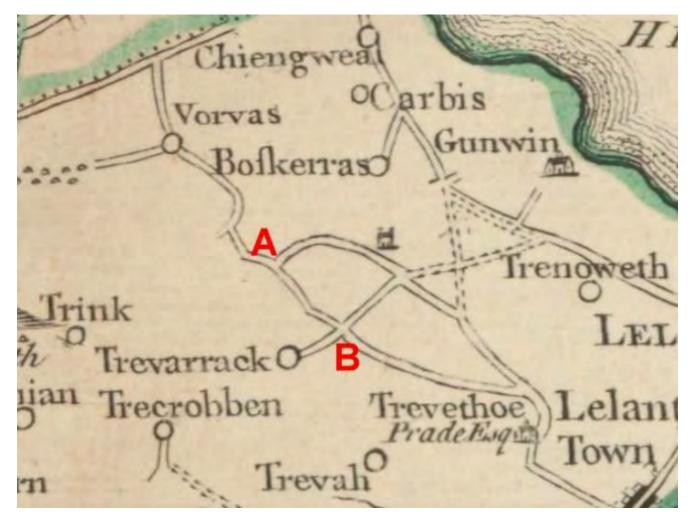
Bartholomew's Half Inch to the Mile Maps of England and Wales, 1919-1924

Clearly shown as road



Martyns Map

Road is clearly identifiable A to B



Half excluded from hereditaments remainder passes through gaps in the red edge to allow the road through.



Forms 37 plot lists for hereditament 157

Parish of	Muy Lelan	1-	Reference No	_15	7
Schedule	No.	Trevar	rack		Farm.
Onl. 9, No.	Description	Traduct	Avea	Price jer orn	Tetal
690	Buildings + gard. Pasture Pasture		1.774		4
721	Pasture		2.894		
691	Pasture		2.831		
694	·** ,		4.022		
692	Arable		2.452		
695	Pasture		3.508		
696	4	Foot Bath	4.040		
651	Hable Pasture		7.334		
652			6.690		
650	Pasture		1.690		
646	*		5.874		
648	Arable		2.187		
693	Pasture		4.435		
686	Lane.		2.981		
685 684	Pasture		5.332		
689	- + Jour		3.669		
719	4 -		1.118		
713	Pasture Croff.		.561		
683	Pasture		6.278		
681	Crop.		1.230		
634	-		1.056		
636			5.008		
647	м		1.941 4.003		
649	4		1.328		
724	"+ Maste Croft: Aralle Basture		1.567		
76789	Croft:		1.567		
768 a	" + Malle		4.436		
7692	rassure		102. 43/	-	

Parish of Muy Lelaur Reference No. 15-7 Farm. Trevarrack Sched Je No. Price per Total Timber Ares Description Orl. S. No. £ 1. d. area Bl: forward 102.447 Pasture 1.251 77761780 . 431 .206 .532 Cottager Pasture .410 779 Partone arable Joor Path 4.312 250 Pasture 725 5.224 727 9.151 5.061 729. 728 2.530 6.383 698 701 766 m 7.931 Most ly word .200 644 146.819 3-27 40 11.040 1469 33 11/2 [15/6] 14700 1/14+ G # B

Tithe Records

Part of Plot 2112



Plot 2112 under 'Roads and Waste'

	Road and waster in de	1.1-20 . 1. 5
2112	Road from Werved to 3	4-1-10
	Read in Treva read through Laitery	. 2 20 1- 3-5
	Goads and weater between	.3 - 0 - 20

Parish Area Books

Plot 644 'Road'

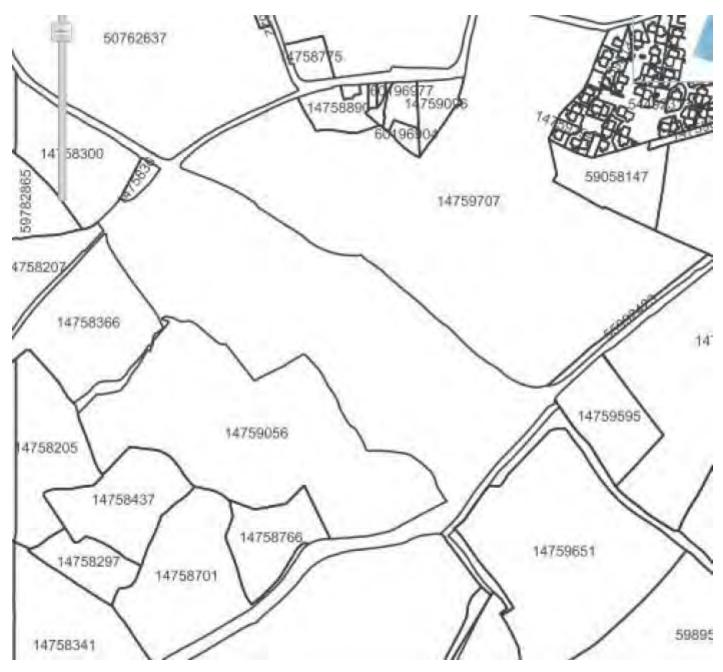
589	1.478	Arable.	638	1.636	Pasture and furze.
590	3.841	Arable.	639	.360	Pasture.
591	2.739	Arable, &c.	640	-453	Arable, &c.
592	4.999	Road.	641	-467	Arable, &c.
593	2.774	Arable.	642	.890	Pasture.
594	2.662	Pasture, &c.	643	1.039	Pasture, &c.
595	-490	Arable, &c.	644	- 870	Road.
596	.669	Arable, &c.	645	1.366	Arable, &c.
597	.333	Houses, gardens, &c.	646	2.872	Arable.
595	-730	Pasture.	647	1.941	Rough pasture, &c.
599	1.027	Arable.	648	1-857	Pasture.
600	3.043	Pasture.	649	4.003	Rough pasture, &c.

Land Ownership

LR polygons show no part of lane is registered (registered in purple)



Land Registry 'Inspire' Map



APPENDIX II - Evidence Sources

OS One Inch Ordnance Survey Maps - One-inch England and Wales, 1888 to 1913 National Library of Scotland/Vision of Britain on-line maps. Ordnance Survey Maps - 25 inch England and Wales, 1841-1952 National Library of Scotland or old-maps.co.uk on-line maps. OS Six Inch Ordnance Survey Maps - Six-inch England and Wales, 1888 to 1913 National Library of Scotland on-line maps. Bartholomew's Half Inch to the Mile Maps of England and Wales, 1919-1924 National Library of Scotland on-line maps. Martyns Map Martyns Map online at Harvard University. Inland Revenue Valuation Records - Finance (1908-10) Act 1910 Photographed at National Archive - British Horse Society. Tithe Records Cornwall Record Office, CD copies. Parish Area Books National Archive =-scanned Google/British Horse Society.