

Cornwall Council

FORM OF APPLICATION FOR MODIFICATION ORDER

Wildlife and Countryside Act 1981

Definitive Map and Statement for the former District / Borough* of Penwith / Kerrier / Carrick / Restormel / North Cornwall / Caradon*

To:	Cornwall Council	
of:	New County Hall, Treyew Road	d, Truro TR1 3AY
I/W	e	
of		
	by apply for an Order under s nitive map and statement for	section 53(2) of the Wildlife and Countryside Act 1981 modifying the the area by:
(a) D	eleting the footpath / bridlev	vay / restricted byway / byway open to all traffic*
f	rom:	Grid RefGrid Ref
t	o:	Grid Ref
(b) A	Adding Restricted Byway	
f	rom: Squires Lane County Road	l U6022 Gridref: SW64502741
t	o:Gipsy Lane County Road U	J6022 Gridref: SW64952769
(c) U	pgrading to a	
f	rom:	
t	0:	
	/arying /adding to the particu <i>raffic *</i>	llars relating to the footpath/bridleway/restricted byway/byway open to
f	rom:	Grid Ref
ţ	0:	Grid Ref
ł	oy providing that	
	and shown on the map accom	

/ We attach copies of the foll faction of the foll faction:	owing docume	entary eviden	ce (including s	tatement or	withesses/ in	support
	——————————————————————————————————————			I		
Docome	Nory E	vidence.	Machoo	Λ		

						•••••
						uning)
			in	1		
igned:		Dated	://	August	2019	

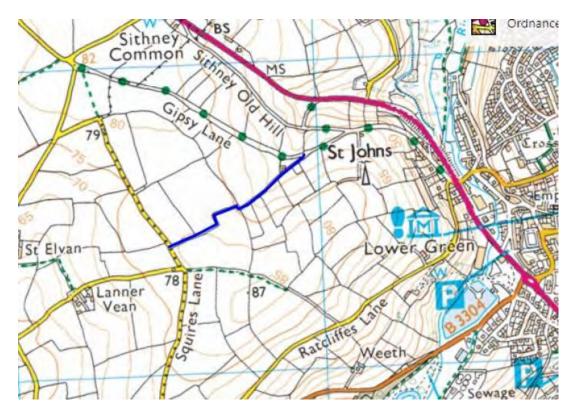
Application Details

Our Path Reference: 213/D Grid Reference: SW647275

Parish: Helston

Map of Path:

Path applied for shown in blue



Description of Path:

Path starts at Squires Lane County Road U6022 SW64502741 and ends at Gipsy Lane County Road U6022 SW64952769

Old Hedged lane

Current Recorded Status:

Path is not recorded on the Definitive Map

Status being applied for: Restricted Byway

Notes:

Part of the path applied for is known to be obstructed at eastern end. Path is walked, ridden and cycled.

In 2013 the landowner at the eastern end diverted the path running between his two plots onto a new path running north along his boundary. Local walkers and riders have been regularly using this new path instead. The landowner is happy to dedicate this new path. The applicant will accept the route being applied for to be diverted onto the new used path section provided by the landowner.

Our Path Reference: 213/D Grid Reference: SW647275

Path starts at Squires Lane County Road U6022 SW64502741 and ends at Gipsy Lane County Road

U6022 SW64952769

Documentary Evidence

Evidence from Maps:

Old maps provide very good evidence of the history of roads and other paths. Whilst such maps themselves do not record any user rights, any routes must have been significant enough to be mapped and the maps were intended for use by the public. If old maps clearly show the way marked as a road or old lane it is very good supportive evidence of the way being a road.

OS One Inch Ordnance Survey Maps - One-inch England and Wales, 1888 to 1913

Sheet 359: 1895 Path is clearly shown as a lane.

Ordnance Survey Maps - 25 inch England and Wales, 1841-1952

Cornwall LXXVI.9 Surveyed: 1877 Path is clearly shown as a road or lane, plot no. 2125

OS Six Inch Ordnance Survey Maps - Six-inch England and Wales, 1888 to 1913

Cornwall LXXVI.SW Surveyed: 1877 to 1878 Path is clearly shown as a road or lane.

Ordnance Survey, 1:25,000 maps of Great Britain - 1937-1961

SW62 Publication date: 1960 - Path is clearly shown as a road.

Bartholomew's Half Inch to the Mile Maps of England and Wales, 1919-1924

These half-inch to the mile (1:126,720) maps were produced with recreation use by motorists and tourists in mind, these maps were popular and influential.

Sheet 37 - Cornwall 1903 Path is shown as a Road.

Primary Evidence:

<u>Inland Revenue Valuation Records - Finance (1908-10) Act 1910</u>

These maps on their own can provide very good evidence of a RoW. If a track is uncoloured on the map, this is very good evidence that it was excluded as being a public road. Footpaths and bridleways are usually included in the hereditament (plot area) but there is a deduction for them in the valuation. It is often not easy to positively identify the routes of footpaths and bridleways for large hereditaments but it may be easier for smaller ones.

IR128/5/921 not available on line - need to check CRO copy.

Tithe Records

The tithe maps and apportionments are an important source of information about the history and topography of a parish. They provide details of land ownership and occupation, and the type of cultivation of the land. They were produced in order to assess the tithe payable in cash to the parish church for the support of the church and its clergy. Roads were specifically excluded from tithe payments and thus can provide valuable evidence for the existence of Rights of Way. The tithe apportionment often describes public tracks as "Common, wastes and roads" or sometimes "Roads and

rivers", which are all areas which generated no tithes for the church. Often such areas excluded from tithe are shaded in a sienna coloured wash. Tithe records can provide reputable evidence on their own taken in support of other standards of public records.

Sithney map 8. Map slightly damaged. Road made up of several a plots -2814 (p75). - Road - with owner possibly tithe payable but not clear. Also plots 641, 642 (p17) 2877, (p77). which are all under Roads and Wastes with no owner, occupier or tithes payable.

Parish Area Books

Sithney Plot no 2125 is described as 'Road'.

Handover Maps 1929 Act

Helston, clearly shown as a maintainable public road. Exceptionally good evidence.

Other Evidence:

Land Ownership

Exclusion of a path from land registrations on either side is very suggestive of public rights. However where an adjacent registration includes a path this does not give any indication against public rights. Land registrations sometimes deliberately or inadvertently extend ownership beyond that shown on the original deeds.

The Land Registry shows path is excluded from registration yet plots either side are all registered apart from one small unregistered plot.

Summary and Statement of Reasons:

The IR map is still to be examined. The Tithe map shows most of the path as a plot listed under 'Roads and Wastes'. The OS 25 inch and associated Area Book evidence gives plot as Road. The Helston 1929 Handover Map shows the path marked as a road maintainable at public expense. The combination of the evidence from Old Maps, Tithe Map, Area Book gives very strong indication that the path is highway and now should be recorded with Restricted Byway Status. This is totally confirmed by the marking of the path on the Handover Map as a maintainable road.

The Land Registry shows the path is excluded from registration re-enforcing this conclusion.

In order to be able to modify the definitive map and statement, the Surveying Authority needs to have a discovery of evidence which shows, on the balance of probabilities, that highway rights exist. While no single piece of evidence is necessarily conclusive, the applicant believes that taken as a whole the evidence demonstrates highway reputation.

APPENDIX I - Documents and Photos

View off Squires Lane



OS One Inch Ordnance Survey Maps - One-inch England and Wales, 1888 to 1913 Clearly shown as a lane.



Ordnance Survey Maps - 25 inch England and Wales, 1841-1952

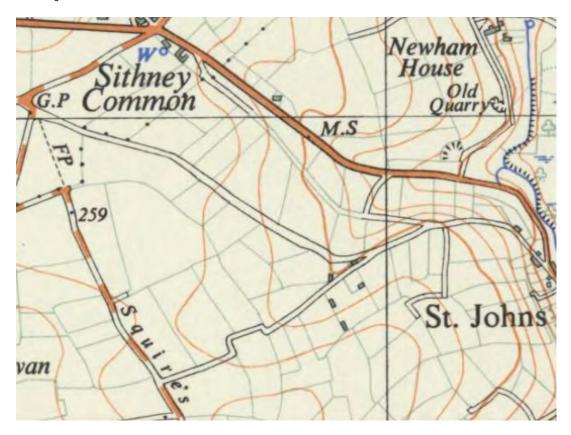
Clearly shown as a lane, plot 2125



OS Six Inch Ordnance Survey Maps - Six-inch England and Wales, 1888 to 1913 Clearly shown as a lane.



Ordnance Survey, 1:25,000 maps of Great Britain - 1937-1961 Clearly shown as a lane.



Bartholomew's Half Inch to the Mile Maps of England and Wales, 1919-1924 Clearly shown as a road



Tithe Records

Eastern Half



Western Half



Apportionment 2814 'Road'

Numbers	NAME A.D DESCRIPTION	STATE	QUANTITIES			Amount of Rest Charge apportunes applications, and to whom payable,			
to Plan	of LANDS AND PREMISES.	of CULTIVATION.	STATUTI	ia ME	ASURE.		ABLE ICAB	то	PAYAU
28/1	Lanna bean continue More of lane full More pila More curas More More	Autho	3%	1	10 71	*		4.	£,
2884	maa i i i i i i i i i i i i i i i i i i		69	1	17	7	15	4	9

Sist of anton Elections 1. 34 1. 34 1. 34 1. 34 1. 34 1. 34 1. 34 1. 34 1. 34 1. 34 1. 34 1. 34 1. 34 1. 34 1. 34 1. 34 1. 34 1. 34 1. 34 1. 34 1. 34 1. 34 1. 34 1. 34 1. 34 1. 34 1. 34 1. 34 1. 34 1. 34 1. 34 1. 34 1. 34 1. 34 1. 34 1. 34 1. 34 1. 34 1. 34 1. 34 1. 34 1. 34 1. 34 1. 34 1. 34 1. 34 1. 34 1. 34 1. 34 1. 34 1. 34 1. 34 1. 34 1. 34 1. 34 1. 34 1. 34 1. 34 1. 34 1. 34 1. 34 1. 34 1. 34 1. 34 1. 34 1. 34 1. 34 1. 34 1. 34 1. 34 1. 34 1. 34 1. 34 1. 34 1. 34 1. 34 1. 34 1. 34 1. 34 1. 34 1. 34 1. 34 1. 34 1. 34 1. 34 1. 34 1. 34 1. 34 1. 34 1. 34 1. 34 1. 34 1. 34 1. 34 1. 34 1. 34 1. 34 1. 34 1. 34 1. 34 1. 34 1. 34 1. 34 1. 34 1. 34 1. 34 1. 34 1. 34 1. 34 1. 34 1. 34 1. 34 1. 34 1. 34 1. 34 1. 34 1. 34 1. 34 1. 34 1. 34 1. 34 1. 34 1. 34 1. 34 1. 34 1. 34 1. 34 1. 34 1. 34 1. 34 1. 34 1. 34 1. 34 1. 34 1. 34 1. 34 1. 34 1. 34 1. 34 1. 34 1. 34 1. 34 1. 34 1. 34 1. 34 1. 34 1. 34 1. 34 1. 34 1. 34 1. 34 1. 34 1. 34 1. 34 1. 34 1. 34 1. 34 1. 34 1. 34 1. 34 1. 34 1. 34 1. 34 1. 34 1. 34 1. 34 1. 34 1. 34 1. 34 1. 34 1. 34 1. 34 1. 34 1. 34 1. 34 1. 34 1. 34 1. 34 1. 34 1. 34 1. 34 1. 34 1. 34 1. 34 1. 34 1. 34 1. 34 1. 34 1. 34 1. 34 1. 34 1. 34 1. 34 1. 34 1. 34 1. 34 1. 34 1. 34 1. 34 1. 34 1. 34 1. 34 1. 34 1. 34 1. 34 1. 34 1. 34 1. 34 1. 34 1. 34 1. 34 1. 34 1. 34 1. 34 1. 34 1. 34 1. 34 1. 34 1. 34 1. 34 1. 34 1. 34 1. 34 1. 34 1. 34 1. 34 1. 34 1. 34 1. 34 1. 34 1. 34 1. 34 1. 34 1. 34 1. 34 1. 34 1. 34 1. 34 1. 34 1. 34 1. 34 1. 34 1. 34 1. 34 1. 34 1. 34 1. 34 1. 34 1. 34 1. 34 1. 34 1. 34 1. 34 1. 34 1. 34 1. 34 1. 34 1. 34 1. 34 1. 34 1. 34 1. 34 1. 34 1. 34 1. 34 1. 34 1. 34 1. 34 1. 34 1. 34 1. 34 1. 34 1. 34 1. 34 1. 34 1. 34 1. 34 1. 34 1. 34 1. 34 1. 34 1. 34 1. 34 1. 34 1. 34 1. 34 1. 34 1. 34 1. 34	
630 2 Road adjoining south one of RC 1 2 Road adjoining North enough to the 1 2 Gard of blook lane 1 1 3 641 2 Rane adjoining Set field 1 2 Road adjoining Set field 1 2 Road adjoining Set field 1 2 Road adjoining Set field 1 2 Rane 1 2 Rane adjoining Set field 1 2 Rane 1 2 Rane adjoining Set field 1 2 Rane 1 2 R	
637 2 Rear adjoining Lette one of the 1 1 1 1 1 1 1 1 1 1 1 1 1 1 1 1 1 1 1	
637 2 Rear adjaining South one of Re 638 2 Road adjaining Northern one of 86 3 6 6 6 6 6 6 6 6 6 6 6 6 6 6 6 6 6	
630 2 Road abjoining Northern one of 80 1 1 3 1 1 3 1 1 1 1 1 1 1 1 1 1 1 1 1	
639 Litera adjoining North encofficie	
641 & lane abjoining For field	
641 & tane adjoining He field	
642 Part of Road	
6/13 Wall those depresons he con any too	- 3
643 Half Roan dejoining 10 soy and son	
044 Stat of Nout	
143 2 16000 abjoining 10397	
640 Suit of Gue Meet cane	
buy Out of Sano	
648 Roas and part of River	
649 Wak and of River	
bee war and a of hore	
131 2 of Never adjoining horsby and	
2 " // " "	* h _ m _ m
of of in PAYABLE	TO PAYABLE TO
the Plan. LANDS AND FREMISES. CULTIVATION. STATUTE MEASURE. VICAR.	IMPROPRIATOR
4 4 5 4 6	1 2 2 4
Roun uno Heuster	
soys & the roue abjoining the say	
25/4 2 me read arrang the south on	
of he 2846	
2878 Start of Jething Common Jano	
2876 Swam trans	
2876 Quany land	
2876 Quany lane	
2876 Quany land	
2876 Swany land . 2876 Suring land leaving toward Land to	
2876 Quany land	
2876 Quany land	
2876 Suany land	
2876 Suany land	
2876 Swany Cano Cating toward Lanner 2876 Sint of Sange Came arjening southers 2876 Sint of Sange Came arjening southers 2879 Sant of George Special Lane 2880 Sant of Course 2881 2 the Caro movining 112 2867 2882 Sant of saint Catine Hills 2883 touch and 2 of Niver arjening 1188 2884 touch and 2 of Niver arjening 1188 2884 touch and 2 of Niver arjening 1188	
2876 Quany tano	44 44 44 44

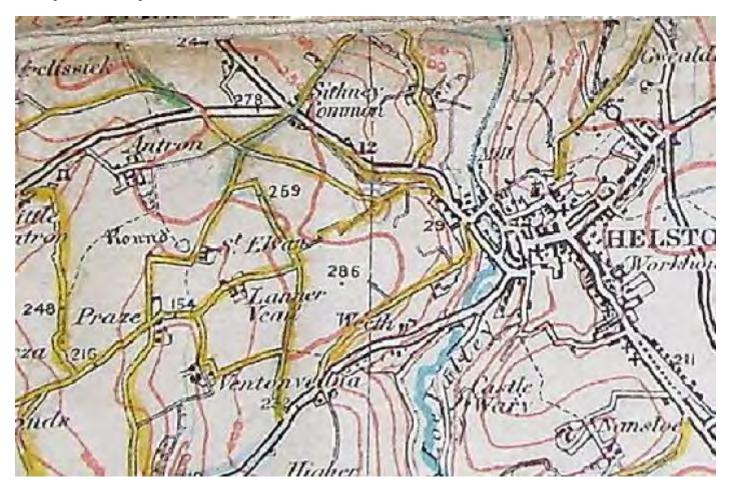
Parish Area Books

Plot 2125 'Road'

	D 000			- 410	444 40101
2072	3.054	Arable.	2120	2.199	Arable.
2073	3.143	Arable.	2121	5.337	Arable.
2074	6 - 569	Pasture.	2122	4.722	Pasture.
2075	3.861	Pasture.	2123	3.590	Arable.
2076	2.870	Arable.	2124	1.938	Arable.
2077	1-853	Pasture.	2125	-818	Road.
2078	1.593	Pasture.	2126	1.131	Arable.
2079	2.545	Arable.	2127	2.081	Arable.
2080	1-883	Arable.	2128	1.028	Arable.
2081	-370	Arable.	2129	2.412	Arable.
2012	1.609	Arabla	9130	9.017	Pastura

Handover Maps 1929 Act

Clearly marked in yellow as maintainable road.



APPENDIX II - Evidence Sources

OS One Inch Ordnance Survey Maps - One-inch England and Wales, 1888 to 1913

National Library of Scotland/Vision of Britain on-line maps.

Ordnance Survey Maps - 25 inch England and Wales, 1841-1952

National Library of Scotland or old-maps.co.uk on-line maps.

OS Six Inch Ordnance Survey Maps - Six-inch England and Wales, 1888 to 1913

National Library of Scotland on-line maps.

Ordnance Survey, 1:25,000 maps of Great Britain - 1937-1961

National Library of Scotland on-line maps.

Bartholomew's Half Inch to the Mile Maps of England and Wales, 1919-1924

National Library of Scotland on-line maps.

Inland Revenue Valuation Records - Finance (1908-10) Act 1910

Photographed at National Archive - British Horse Society.

Tithe Records

Cornwall Record Office, CD copies.

Parish Area Books

National Archive =-scanned Google/British Horse Society.

Handover Maps 1929 Act

Cornwall Council photographed copies.